
## Lesson 3: THE UK'S HIGHEST PEAKS

### Part I: Quick Quiz

- I) Who were first two people to climb Mount Everest?
  - a) Colonel John Hunt and Edmund Hillary
  - b) Tenzing Norgay and Edmund Hillary
  - c) Brian Blessed and Tenzing Norgay
  - d) Tenzing Norgay and Colonel John Hunt

#### 2) When was the first successful ascent of Mount Everest?

- a) May 1953
- b) July 1969
- c) July 1953
- d) May 1969
- 3) Name three dangers faced by mountaineers:



#### 4) Match the words to the definitions:

Crevasse	A slow moving river of ice	
Peak	The point where sides of mountains meet	
Glacier	A deep crack in a glacier	
Ridge	The highest point of a mountain	

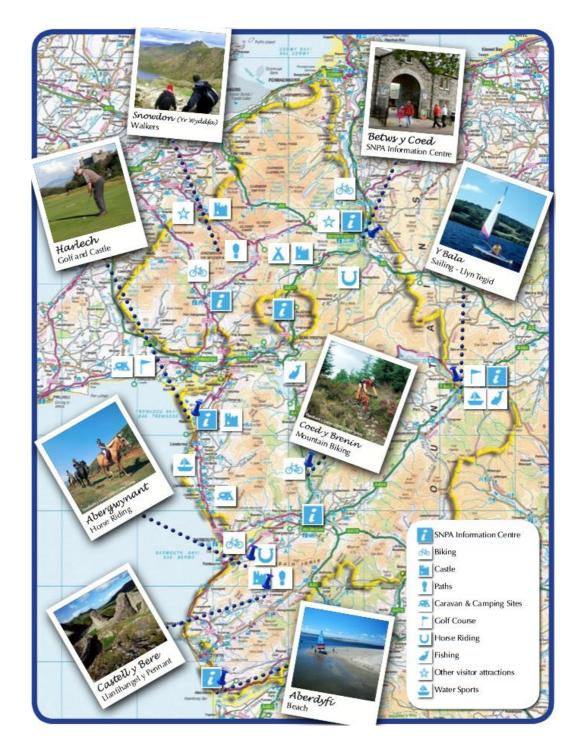


# Part 2: The UK's highest mountains

Name of mountain	Height	Country	

# Part 3: Using Maps To Explore Mount Snowdon

## a) Symbols and keys



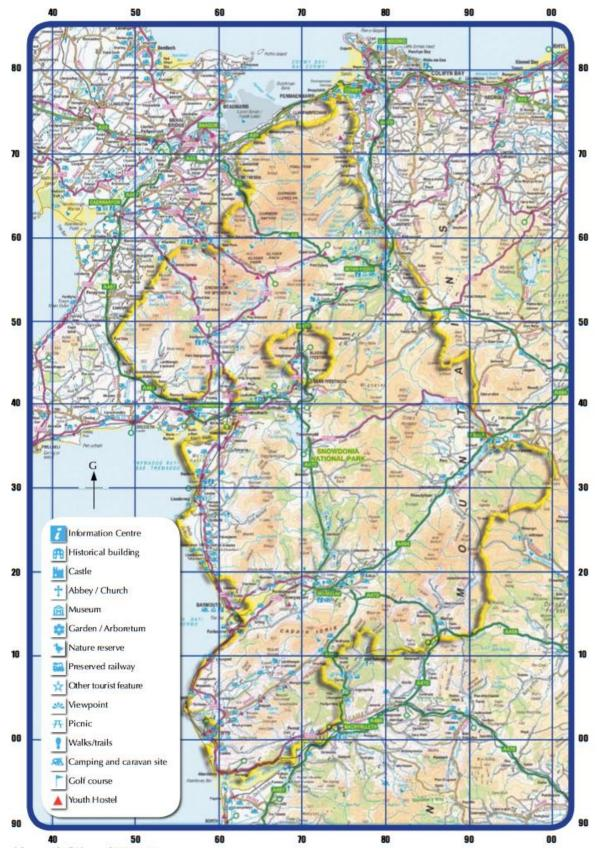
٦

# 

I. How many different horse-riding centres are there?			
2. How many different campsites are there?			
3. Which is more popular, golf or cycling?			
4. How many castles can you visit in Snowdon National park?			
5. Why are you unlikely to see this symbol: 📤 at the top of Mount Snowdon?			
6. Why are symbols and keys useful?			

## Part 3: Using Maps To Explore Mount Snowdon





© copyright Charles Dickens Primary School



I.Which villages/towns are within Snowdonia National Park and which are outside the boundary?

Village/Town	Grid Ref	In	Out
Conwy	7070		
Machynlleth	7000		
Y Bala	9030		
Llanberis	5060		
Harlech	5030		
Betws y Coed	7050		
Dolgellau	7010		

2. In which grids can you see the following features:

Features	Grid Ref
Most campsites	
No town or village	
Three youth hostels	

3. There are eight youth hostels in Snowdon. Which is the most:

Direction	Grid Ref
Northern	
Southern	
Eastern	
Western	